

IPRG



	ADDRESS	SALE PRICE	TOTAL UNITS	NEIGHBORHOOD
0	229 Calyer Street	\$1,300,000	8	Greenpoint


- * Transactions between \$1,000,000-\$50,000,000 from January 1, 2021 March 31, 2021
- * Zip Codes: 12206, 11211, 11222, 11249
- * Neighborhoods include: Greenpoint & Williamsburg

COMPLETE MUTLIFAMILY MARKET METRICS

TRANSACTIONS

\$1.30M \$VOLUME

UNITS









ADDRESS	SALE PRICE	TOTAL UNITS	NEIGHBORHOOD
149 Franklin Street	\$4,850,000	7	Greenpoint
2 43 Franklin Street	\$2,900,000	4	Greenpoint
3 742 Driggs Avenue	\$2,230,000	3	Williamsburg
4 260 Berry Street	\$2,100,000	3	Williamsburg
398 Manhattan Avenue	\$2,075,000	5	Williamsburg

^{*} Transactions between \$1,000,000-\$50,000,000 from January 1, 2021 - March 31, 2021


COMPLETE MIXED-USE MARKET METRICS

TRANSACTIONS SOLD

\$14.16M \$VOLUME SOLD 22
UNITS
SOLD

^{*} Zip Codes: 12206, 11211, 11222, 11249

^{*} Neighborhoods include: Greenpoint & Williamsburg









ADDRESS	SALE PRICE	TOTAL BSF	NEIGHBORHOOD
166 Berry Street	\$31,300,000	16,740	Williamsburg
340-542 Graham Avenue	\$4,940,200	9,696	Greenpoint
1-7 Withers Street	\$4,500,000	14,640	Williamsburg
31 Orient Avenue	\$1,850,000	5,000	Williamsburg
5 151 Freeman Street	\$1,850,000	5,000	Greenpoint
94 Herbert Street	\$1,650,000	4,000	Williamsburg
228 South 2nd Street	\$1,645,000	4,800	Williamsburg
93 McGuinness Boulevard	\$1,522,386	10,000	Greenpoint
151 Newel Street	\$1,450,000	5,000	Greenpoint

^{*} Transactions between \$1,000,000-\$50,000,000 from January 1, 2021 - March 31, 2021

COMPLETE DEVELOPMENT SITE MARKET METRICS

TRANSACTIONS

\$50.71M \$ VOLUME

74,876 SOLD

^{*} Zip Codes: 12206, 11211, 11222, 11249

^{*} Neighborhoods include: Greenpoint & Williamsburg

YEAR OVER YEAR

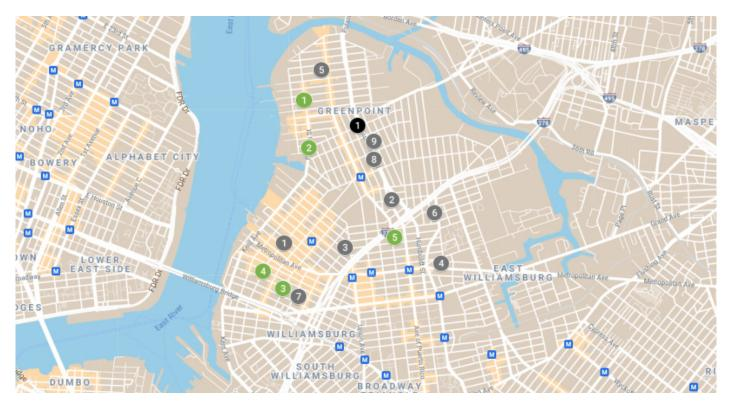
COMPARED TO Q1-2020

**Summary of Q1 Transactions in North Brooklyn



WILLIAMSBURG

	MULTIFAMILY	MIXED-USE	DEVELOPMENT			
\$/SF	NO MULTIFAMILY SALES	\$760 +33% YoY	\$660/BSF +9% YoY			
\$/UNIT	NO MULTIFAMILY SALES	\$619,444 -12% YoY	-			
GREENPOINT						
	MULTIFAMILY	MIXED-USE	DEVELOPMENT			
\$/SF	\$236 -49% YoY	\$699 N/A	\$330 -3% YoY			
\$/UNIT	\$162,500 -55% YoY	\$708,929 N/A	-			



MULTIFAMILY

1 229 Calyer Street

MIXED USE

- 149 Franklin Street
- 43 Franklin Street
- 742 Driggs Avenue
- 4 260 Berry Street
- 398 Manhattan Avenue

DEVELOPMENT SITES

- 166 Berry Street
- 2 540-542 Graham Avenue
- 1-7 Withers Street
- 4 31 Orient Avenue
- 151 Freeman Street
- 94 Herbert Street
- 228 South 2nd Street
- 93 McGuinness Boulevard
- 151 Newel Street

NORTH BROOKLYN TEAM



DEREK BESTREICH 718.360.8802 DBestreich@IPRG.com



LUKE SPROVIERO 718.360.8803 LSproviero@IPRG.com



DONAL FLAHERTY 718.360.8823 DFlaherty@IPRG.com



HAKEEM LECKY 718.360.8835 HLecky@IPRG.com




COREY HAYNES 718.360.1942 CHaynes@IPRG.com





INVESTMENT PROPERTY REALTY GROUP

45 Broadway, 29th Floor New York, NY 10006



IPRG

ALL BROKERS ARE NOT CREATED EQUAL.

CALL FOR A COMPLIMENTARY PROPERTY VALUATION

WWW.IPRG.COM | 718.360.8801

Investment Property Realty Group, LLC | 45 Broadway, 29th FI, New York, NY 10006



